Ashford Dunwoody Road Corridor Study Public Open House - November 29, 2016

ABOUT THE STUDY

In 2014, the City of Brookhaven adopted a Comprehensive Transportation Plan (CTP), which recommended, among other things, a corridor visioning study for Ashford Dunwoody Road.

Building upon this recommendation, in 2015 the City initiated a corridor study for Ashford Dunwoody Road to develop a vision for a multi-modal corridor that:

- Serves the needs of all users;
- Is harmonious with existing development and future growth along the corridor;
- Minimizes negative impacts to property owners and neighborhoods along the corridor;
- Has broad community support from citizens, stakeholders, and other partners; and
- Is cost-effective and implementable.

The boundaries of the study are from Peachtree Road (SR 141) on the south to the City Limits near I-285 on the north.

The goal of this phase of the study is to identify typical cross sections for different segments of the corridor as well as intersection improvements that will address operations and safety for all users in a context-sensitive manner.

Upon approval of the recommendations by City Council, the City will develop a plan to fund and implement the recommended projects. The design details of the recommendations will be worked out during the future planning and design of individual projects. This process will include opportunities for the community to review and provide input on the proposed design details.



Sept. 12, 2016 Community Workshop



Preserve Neighborhoods

Ashford Dunwoody Road ... "should be a safe, efficient, inviting, and convenient multi-modal corridor that provides all users with access to a variety of destinations in a harmonious, cost-effective manner that enables neighborhoods and businesses to thrive. People are able to move safely and efficiently along, through, and within the corridor to connect with neighborhoods, workplaces, institutions, and activity centers on foot, bike, car, bus or other mode in a way that preserves and enhances surrounding neighborhoods, green space, and the community in general."



Project Overview

OVERALL VISION and ISSUES ADDRESSED

The recommendations seek to address common concerns, listed below, and to strike a balance between operational improvements and creating a safe and comfortable environment for all users. Recommendations include operational improvements at key intersections, such as longer or additional turn lanes; a design that accommodates a 35-mph speed limit; a reconfiguration of the Johnson Ferry Road intersections; and continuous, safe facilities for people biking or walking.

- Traffic signal timing
- Pedestrian safety and inadequate pedestrian facilities in some areas
- Street crossings
- Lack of turn lanes
- Desire to preserve residential neighborhoods and natural areas or green spaces
- Cut-through traffic in neighborhoods
- Speeding vehicles

- Ability to safely turn onto and off of Ashford Dunwoody Road from side streets
- Traffic congestion on Ashford Dunwoody Road
- School traffic on Ashford Dunwoody Road
- Volume, congestion, and confusion at the intersection of Ashford Dunwoody Road and Johnson Ferry Road





Reduce Congestion



Provide Bicycle Access



Ensure Pedestrian Safety



Corridor Vision



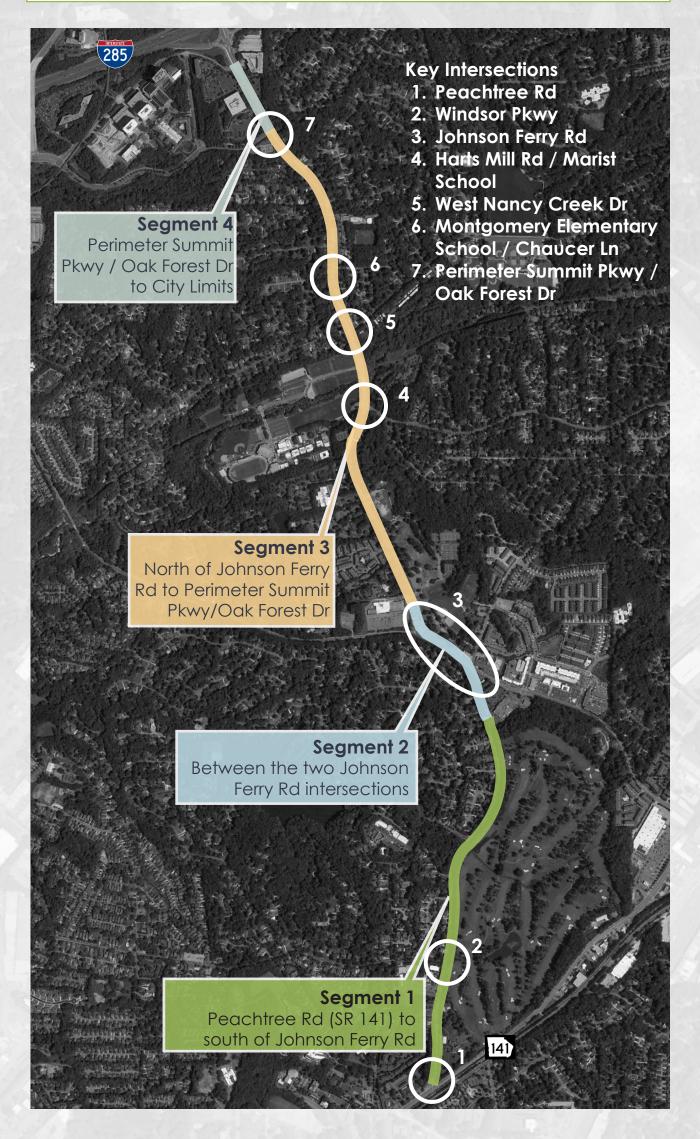
nsultant Project Manager at the





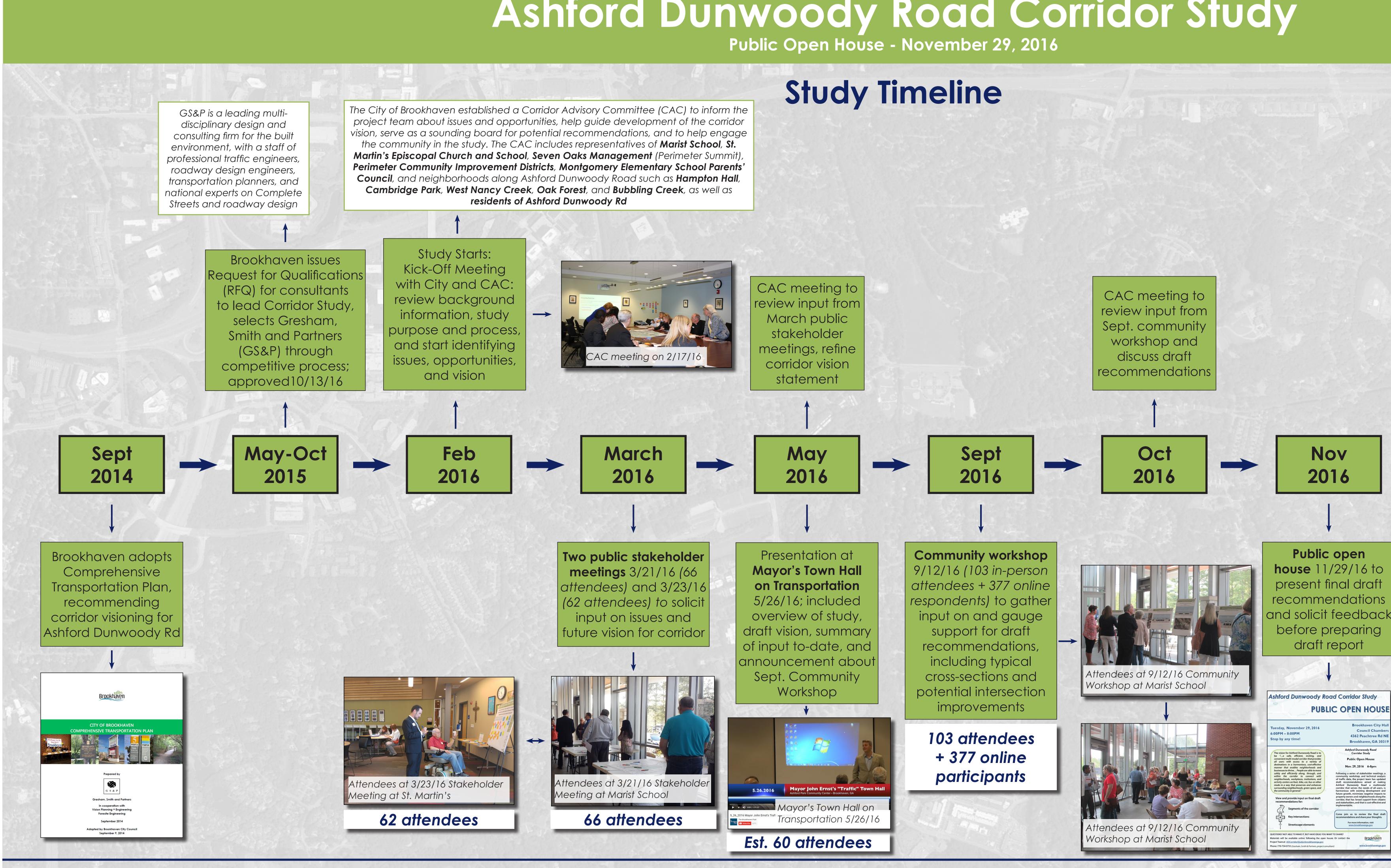
Enhance Green Space

STUDY AREA MAP





The City's Project Manager speaks with attendees during the Sept. 12, 2016 Community Workshop



The City of Brookhaven maintains a strong communications and outreach program. Through these platforms, announcements about the Ashford Dunwoody Road Corridor Study were able to reach 10,000 followers on Nextdoor; 3,884 people on Facebook; 3,145 email newsletter subscribers; and 2,699 followers on Twitter. In addition, over the course of the study, the project team has compiled a contact list of 256 individuals who have participated, contacted the project team, and/or provided feedback.

The City conducted extensive outreach for project workshops and public meetings to aid the Public Works Department in engaging the community in the Ashford Dunwoody Road Corridor Study.

Announcements made using were a variety of formats and platforms, 18 City email newsletters, including: posts on the City's website, distribution of paper flyers, three (3) ads in the Brookhaven Reporter, announcements at **City meetings**, and television spots, as well as posts and ads on Facebook and announcements on Nextdoor and Twitter.

City Email Newsletter Blasts

- March 15 and 18;
- May 19 and 20;
- and 30; and

Examples of outreach materials are shown at right.

Ashford Dunwoody Road Corridor Study

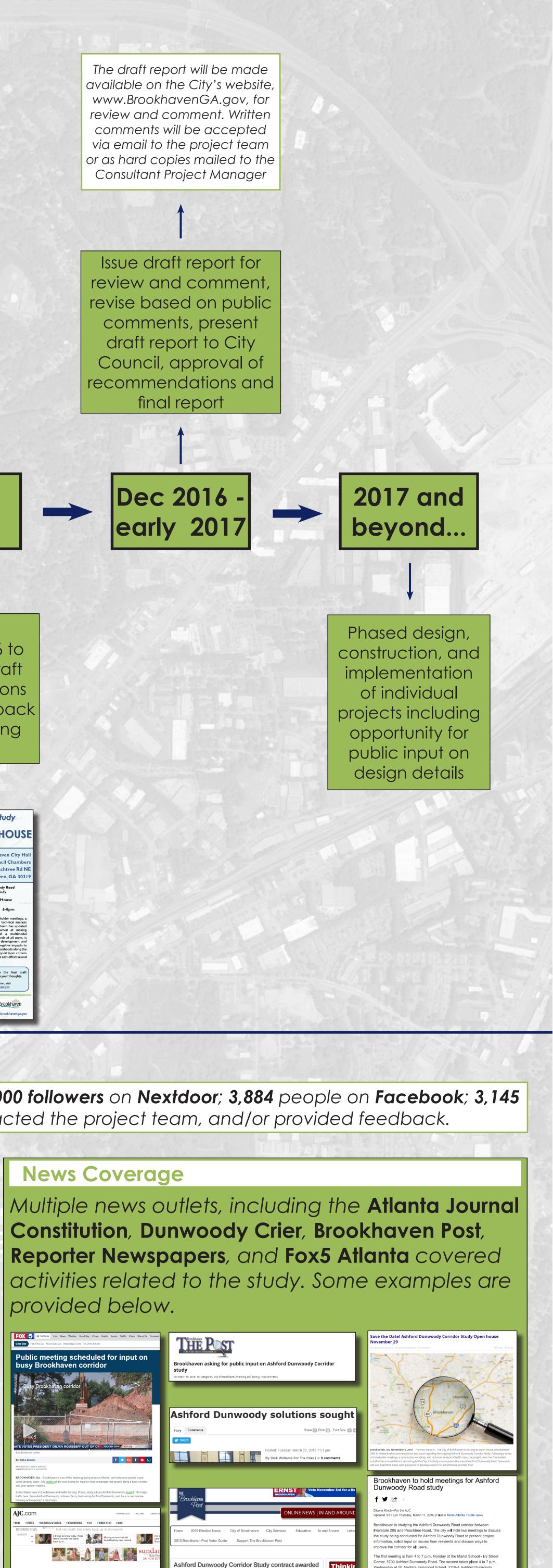
Notices of public meetings and opportunities to provide input into the study ran at least **18 times** in city email blasts, including in the issues

• August 9, 12, 19, and 26; • September 2, 9, 21, 23, • November 3, 4, 10, and 18.



Outreach Activities





Ashford Dunwoody Road study